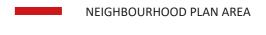
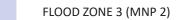
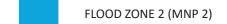


MORTON NEIGHBOURHOOD PLAN

PROPOSALS MAP (NP AREA)







CHARACTER AREAS (MNP 5)

OLD VILLAGE CORE

MILL LANE LEADING TO RURAL AREA 2 (WEST)

LAUGHTON LANE AND RURAL AREA 3 (NORTH)

FIELD LANE, WALKERITH ROAD AND SOUTHLANDS (MID-LATE C20)

FIELD LANE, RURAL AREA (EAST) AND TRENT VALLEY